

# BIKE ROUTES

GET OUT AND SEE THE SITES IN AND AROUND BATH WITH OUR BIKE
HIRE SCHEME

All you need is an SU SPORT MEMBERSHIP!!!





# Two Tunnels Greenway

DISTANCE TIME ABILITY
12.5 MILES 2.5-3.5 HRS LEVEL 3

Combe Down Tunnel (the longest cycling tunnel in the UK)

Midford Castle
Dundas Aqueduct
Canal path

"One of the most scenically varied and sightseeing-rich couple of hours of cycling anywhere in Britain."

The Independent

- A Cross the River Avon onto Fieldings Lane. Please walk your bike across the bridge and give way to pedestrians.
- B Opposite the Roman man artwork is the entrance to Bloomfield Road Open Space, from here you can pop into The Bear, great if you fancy a coffee and cake stop.
- \*1 mile to the Odd Down Cycle Circuit (up steep hill – Bloomfield Road) Visit bathnes.gov.uk/gobybike
- C The ex-railway Devonshire Tunnel is 1/4 mile (408m) long and named after one of the roads that it lies beneath.
- D The second, longer Victorian tunnel is Combe Down, which at 1.03 miles (1672m) is the longest cycling tunnel in the UK.
- E On exiting the tunnels continue over the reservoir – look up hill to the right to see Midford Castle.

#### MIDFORD CASTLE

Once Nicholas Cage's home, this folly was built in 1775 in the shape of the ace of clubs.

#### OPTIONAL EXTRA

Before doubling back towards Monkton Combe/Tucking Mill (where William Smith the "father of Geology" was born in 1769), you could continue a little further (½ mile) to the Hope and Anchor for a break and family-friendly food. There is also the option to continue on National Cycle Network route 24 to Wellow (2.5 miles), Radstock (6.9 miles) or further south to Frome (11.9 miles). The surface on these routes is uneven in places, there are hills and some quiet roads.

- F Take a left off the cycle path and head almost back on yourself towards Monkton Combe.
- G After The Wheelwright Arms (a lovely gastro pub) and Monkton Combe School turn right and drop down onto the quiet road leading to the canal.

H Passing (or stopping at) the potential lunch spot at Brassknocker Basin café & campsite, Angelfish Restaurant, the Somerset Coal Canal (now used for moorings) and Bath and Dundas Canal Company (where you can hire canoes) you will then cross over the canal beside Dundas Aqueduct.

#### DUNDAS AQUEDUCT

An impressive grade 1 listed structure built from Bath stone in 1800, it carries the Kennet & Avon Canal over the River Avon. The main arch has Doric pilasters and balustrades at each end. This was the first canal structure to be designated as a Scheduled Ancient Monument in 1951.

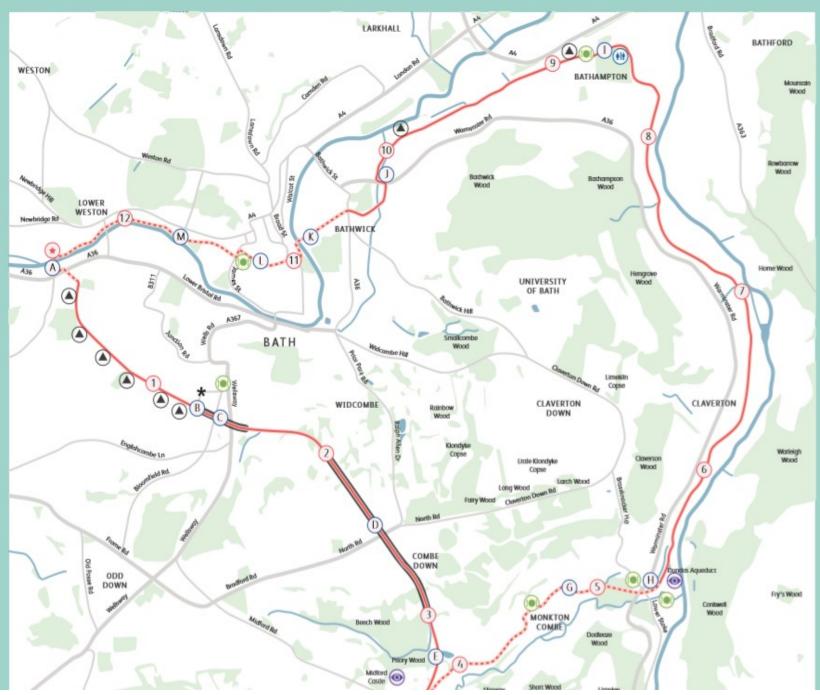
- In front of The George at Bathampton is a beautiful spot for a picnic, or grab some family-friendly food at the pub. Sometimes there is a barge selling ice cream
- J Leave the canal path and go up left to the traffic lights on the pavement and cross Warminster road. You can then drop down Sydney Road – you will pass Sydney Gardens and the Holburne Museum on the right.
- K Pass along the Georgian architectural wonders of Great Pulteney Street and Pulteney Bridge (often featured in period dramas and films).

You are now back in the heart of Bath where you will find many cafés, patisseries, pubs, restaurants alongside a huge range of attractions.

- L If you wish, continue on to Kingsmead Square – which has multiple cafés for a quick coffee and cake.
- M Join the quiet river path for the final mile.

5





# Kennet and Avon Canal to Bradford on Avon

DISTANCE 17.5 MILES TIME 3-4 HRS ABILITY LEVEL 3

## Avoncliff Aqueduct Country pubs Medieval tithe barn

For the late Robin Williams cycling was "the closest you can get to flying": we're sure you'll agree as you soar across the canal paths.

You can hire nextbikes from the nearby Holburne Museum (see pages 3-4 for other hire locations). If coming from further afield you could park at The George in Bathampton.



- A Join the Kennet and Avon Canal at Beckford Road.
- B Alternative start point at The George in Bathampton.
- C After 4.5 miles on the path you will reach Dundas Aqueduct. A short detour straight on will take you to the Brassknocker Basin café & campsite, Angelfish Restaurant, and close by is a restored portion of the historical Somerset Coal Canal, now used for moorings. For canoe and boat hire there is the Bath and Dundas Canal Company.

#### AVONCLIFF AQUEDUCT

Completed by John Rennie and chief engineer John Thomas in 1801, the central span sagged soon after it was built and has been repaired many times.

- D Cross over Avoncliff Aqueduct. This is a rare opportunity to follow the canal path as it traverses the river.
- E A good stopping point is provided in the form of the 16th Century Cross Guns (a family and dog-friendly pub with Box Steam Brewery ales and ciders).
- F 1.5 miles later you will enter Bradford-on-Avon by the medieval Tithe Barn (which is worth a look).

#### TITHE BARN

This 14th century barn was originally part of a monastic grange, owned by the richest nunnery in the land at the time: Shaftebury Abbey. Its beautiful timber cruck roof spans 168 feet (51 metres).

G Join the main road through the town centre. There are a number of foodie options available, including the award-winning Bridge Tea Rooms (on Bridge Street) and the family-run Lock Inn.

#### **QUOINS ORGANIC VINEYARD**

They run tours (£7 for over 18s) the first Sunday of May, June, July, August or September. It's two miles from the Tithe Barn up through Bradford to Little Ashton.

H Return the way you came, or more confident cyclists could return via the Two Tunnels on p.13 (take a left after Avoncliff Aqueduct and head out towards Brassknocker Basin, then continue up hill to Monkton Combe School and left through the village, left again towards Wellow not Bath, near the top of the hill take a sharp right onto cycle path which takes you into the south west of Bath).









#### Map Key

Cycle Route Traffic-tree

0

Starting Point



Mile Markers (outward)



Mile Markers (return)



Points of Interest



**Access Points** 



Refreshments

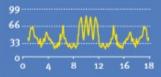


**Tourist Information** 

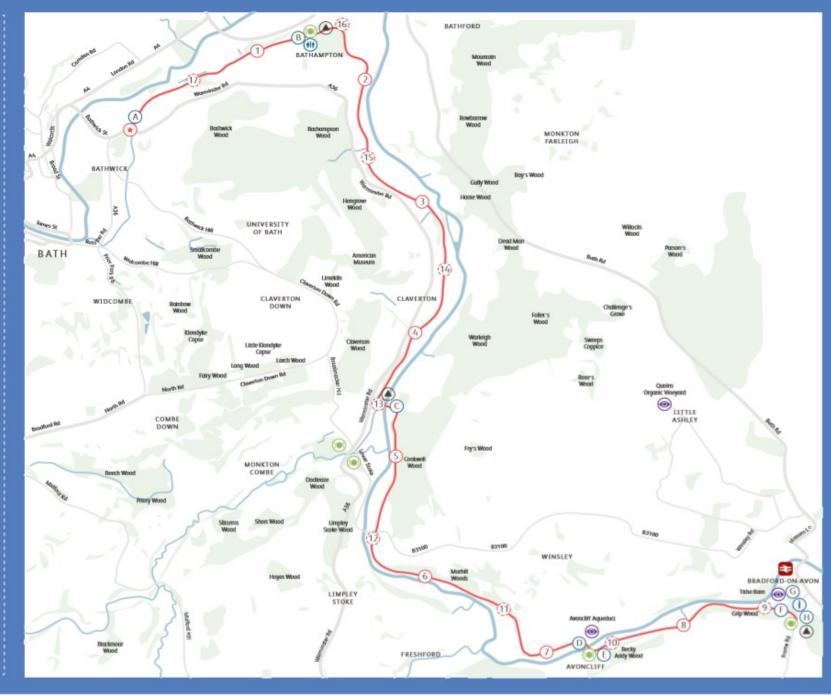


**Public Toilets** 

#### Elevation (m)



Start Elevation: 41m Max Elevation: 70m Gain: 255m Climbs on Route: 5



# Bath to Bristol Railway Path

DISTANCE 13 MILES TIME 2-3 HRS ABILITY LEVEL I

(shorter or longer as suits)

One of the UK's Top 10 Best Cycling Routes

Cosmopolitan Magazine (2014)

## Enfirely traffic-free roufe Riverside pubs Train refurn option Sculptured water fountain

A simple out and back route on the traffic-free Bristol Bath Railway Path. You can make this route shorter by turning around wherever suits you.

For extra routes mentioned joining this route visit betterbybike.info

- A Begin at the path entrance on Brassmill Lane. Follow the straight path out to Saltford, crossing a few bridges and overlooking the countryside.
- B Saltford is a good place to stop, home to a number of great riverside pubs. The Bird in Hand backs onto the cycle path, a good stop for family food or a rest and quick game of boule!

#### SALTFORD BRASS MILL

Check out the Brass Mill – a scheduled ancient monument which has recently been restored, after closure in 1925.

C Bitton Railway Station. There are toilets, a café, restaurant and the chance to ride on a steam train and plenty of stands to lock your bike to should you fancy a picnic on the grass.

#### THE GAIUS SENTIUS FOUNTAIN

This sculpture stands at the spot where the railway intersected a Roman road. It was created in 1992 by Gordon Young in the form of a thirsty Roman Legionnaire. Great for filling your water bottle (button hidden to left)!

D After crossing the road at the Toucan crossing there's another chance for a rest break and some light refreshment at the "Warmley Waiting Room" cafe (open 10.00-16.00 year-round). Their latest feature is a Doctor Who-style Tardis toilet: the "Who loo", complete with flashing light and Tardis sound effects. The flashing light on top of the Tardis alerts people someone is using the bathroom!

- E From here you can access Warmley Forest Park (a former clay quarry), Siston Common, and the Dramway: where horses used to pull coal-laden carts, "drams", down to the River Avon.
- F Bear right to remain on the Railway Path. Then stay on the path and cross two bridges.
- G The Avon Cycleway, an 85-mile circular route around Bristol, joins here and forms part of National Cycle Network route 3 extending all the way down to Lands'
- H Staple Hill Tunnel. The name may derive from the old English word 'steap' meaning 'steep', or it may have described a longforgotten pillar or standing stone – called a 'stapol'.
- I If you fancy exploring further here's a good place to leave the path towards Eastville Park and the River Frome, another beautiful cycling location. You may have noticed that you are now on the descent into Bristol, downhill from here on...
- J The cycle path ends in Newton Park.
  You can turn around here and return along
  the path back to Bath (making the entire
  route 26 miles), or you can cycle 1 mile
  (6-10 mins) to Bristol Temple Meads and
  catch the train back into the centre of Bath.



# BATH TO BRISTOL RAILWAY PATH

#### Map Key

Cycle Route Traffic-tree

Tunnel no exits

•



Starting Point



Mile Markers



Points of Interest



Access Points



Refreshments



Picnic Area

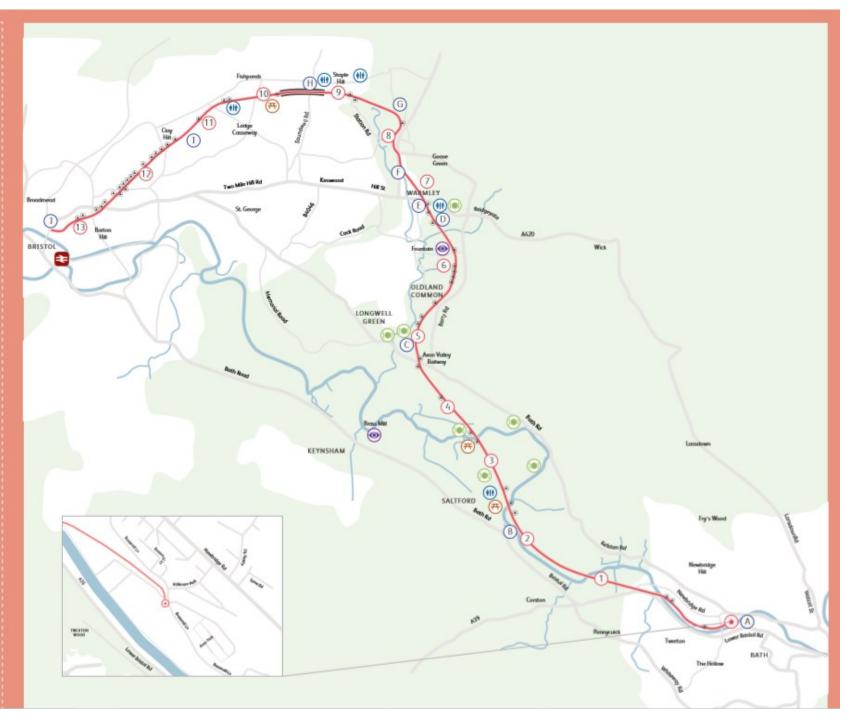


**Public Toilets** 

#### Elevation (m)



Start Elevation: 18m Max Elevation: 83m Gain: 116m



# O Bath City-Centre Cycle Routes

ROUTE

DISTANCE 4.1 MILES TIME 1-2 HRS ABILITY LEVEL 2

Royal Crescent Parks Pulteney Bridge

ROUTE 2

DISTANCE 1.7 MILES TIME 30 MINS ABILITY LEVEL 2

Milsom Street Walcot Street (artisan quarter) Pulteney Weir

## ROUTE I: STARTING FROM ORANGE GROVE

- A Bath Abbey is on your left as you ride out from Orange Grove towards Cheap Street and through the pedestrianised shopping area of the city.
- B Passing the Theatre Royal on your left you will go through the bollards and then over the footpath to reach Queen Square known for its food festivals and boules tournaments.
- C Georgian Architecture is most famously displayed at the Circus and as you continue west to the Royal Crescent. Cross the pavement at the end of the Crescent to drop down Marlborough Buildings to Royal Victoria Park.
- D Enter and circle Royal Victoria Park, including the Botanical Gardens, before cycling along Royal Avenue towards town.
- E Two left turns and a right out of Victoria Park will see you at the top of Milsom Street, a paradise of Georgian architecture, shops, cafés and restaurants.
- F Continue around Grand Parade passing the weir and turning left onto North Parade where you will cross the river and pass the Bath Rugby Ground.
- G Pulteney Road is more heavily trafficked than central Bath so take care as you cross the roundabout at the Holburne Museum.
- H Great Pulteney Street has featured in many period costume dramas.
- Pulteney Bridge cannot be crossed by private car, but bikes are OK! This bridge has also featured in many films.
   On the corner ahead is the Victoria Art Gallery.

#### ROUTE 2: STARTING FROM THE TRAIN STATION

- A Bath Spa Railway Station was designed by Brunel and built in 1840. Brunel Square, opposite the Southgate Shopping Centre, is a haven of culinary delights.
- B Stay in the centre of the lane through Dorchester Street and move into the right lane to pass Churchill Bridge then move straight into the left lane.
- C Green Park Station was once the second railway station for the city; it now hosts a weekly food and drink market and monthly vintage markets featuring local, ethical businesses.

#### oPTIONAL ADDITION

On the corner of the green space on Norfolk Place West you can join the River Avon path. On this out and back you'll come across The Dolphin Pub which has a pub garden and serves family-friendly meals. Also, this path provides access to the Bristol Bath Railway Path route – see page 13. At Bath Marina and Caravan Park turn around and head back along the river path. nextbike users are able to use their toilet facilities: ask at reception.

- D If you're not stopping at Green Park, get into the right hand lane and follow the cycle path along Monmouth Street, go left at the Griffin Inn then immediately right.
- E Cycle along some of Bath's hidden back streets to Milsom Street, a paradise of Georgian architecture, shops, cafés and restaurants.
- F Turn left to do a little circuit of Bath Postal Museum and Walcot Street.
- **G** The Weir and Parade Gardens are a lovely sight, best viewed from the footway.
- H Continue on along Manvers Street to return to the station.

17 18

## BATH CITY-CENTRE CYCLE ROUTES

#### Map Key

....

Cycle Route on Road



Route 1: Start Point, Points of Interest an Mile Markers



Route 2: Start Point, Points of Interest and Mile Markers



Refreshments



**Tourist Information** 

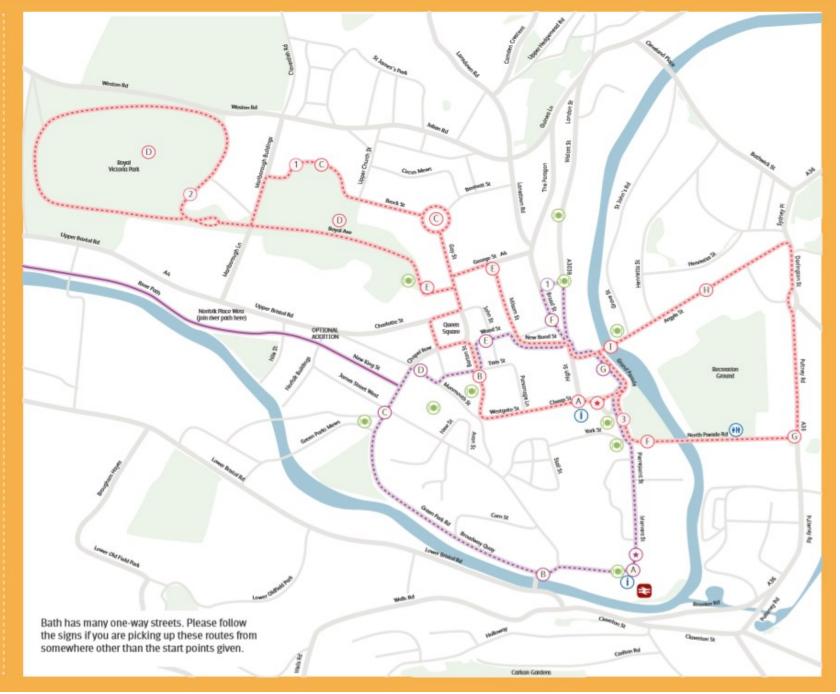


**Public Toilets** 

#### Route 1 Elevation (m)



Start Elevation: 31m Max Elevation: 51m Gain: 63m





### For more Cycle Routes please visit the websites below:-

- https://cycle.travel/city/bradford on avon/days out
- <a href="http://www.cycleboa.co.uk/local-routes.html">http://www.cycleboa.co.uk/local-routes.html</a>
- https://www.sustrans.org.uk/find-a-route-on-the-national-cycle-network/?
   location=null&routetype=null&distance=null&p=1

Any enquires please contact subathsport@bath.ac.uk

